#### **RESOLUTION NO. 2008-152**

- A RESOLUTION OF THE CITY COUNCIL OF THE CITY OF ELK GROVE APPROVING A LAGUNA RIDGE SPECIFIC PLAN AMENDMENT, TENTATIVE PARCEL MAP, CONDITIONAL USE PERMIT, AND DESIGN REVIEW FOR VINEYARD AT MADEIRA PROJECT NO. EG-07-123, APNS: 132-0050-074 AND 132-0050-075
- WHEREAS, Taylor Village Sacramento Investments Partners LP (the "Applicant") filed an application with the City of Elk Grove ("City") for a Laguna Ridge Specific Plan Amendment, Tentative Parcel Map, Conditional Use Permit, and Design Review, all of which hereinafter is referenced as the "Project"; and
- WHEREAS, the proposed Project is located on approximately 20 gross acres located at the southeast corner of Bruceville Road and Whitelock Parkway, on real property particularly described as APNs: 132-0050-074 and 132-0050-075 (the "Property"); and
- WHEREAS, the amendment to the Laguna Ridge Specific Plan would change the land use designation of approximately 2.5 acres from RD-15 to Shopping Center; and
- WHEREAS, the Tentative Parcel Map would create 6 commercial parcels and also provides for dedication of land for public purposes and right-of-way; and
- WHEREAS, the Conditional Use Permit would allow the operation of a drivethrough facility within 300 feet of a residential property and allow the construction of a building for a Retail Discount Store; and
- WHEREAS, the Design Review approval would allow the development of a retail shopping center containing about 189,000 square feet of floor area on a 16.5 net acre site; and
- WHEREAS, the City Council is the appropriate authority to hear and take action on this Project after a recommendation by the Planning Commission; and
- WHEREAS, the Planning Commission considered the Project at a duly-noticed public hearing on June 5, 2008; and
- WHEREAS, at the conclusion of the public hearing, the Planning Commission forwarded the Project to the City Council with a recommendation for approval by a 5-0 vote; and
- WHEREAS, the City has determined that the Vineyard at Madeira Project is exempt from environmental review under the California Environmental Quality Act (CEQA) pursuant to Section 15183 of the State CEQA Guidelines; and

WHEREAS, the Design Review application includes a 10% reduction in the number of parking spaces required for the Target store and also includes a Uniform Sign Program.

**NOW, THEREFORE, BE IT RESOLVED** that the City Council of the City of Elk Grove hereby approves:

- 1. Laguna Ridge Specific Plan Amendment, as shown on Exhibit A; and
- 2. Tentative Parcel Map, Conditional Use Permit and Design Review in accordance with the conditions of approval, as shown on Exhibit B.

# California Environmental Quality Act (CEQA)

# Finding:

The proposed Vineyard at Madeira project is exempt from CEQA.

## Evidence:

CEQA Guidelines Section 15183 (Public Resources Code §21083.3), provides that projects which are consistent with a Community Plan, General Plan or Zoning for which an EIR has been certified "shall not require additional environmental review, except as might be necessary to examine whether there are project-specific significant effects which are peculiar to the project or its site." In order to determine whether the proposed project caused such effects, staff prepared an Initial Study pursuant to CEQA. The results of the study concluded that the environmental impacts of the project were properly addressed in the previously certified Environmental Impact Report for the Laguna Ridge Specific Plan and its associated Mitigation Monitoring and Reporting Plan, to which the proposed project is subject. Therefore, CEQA Guidelines Section 15183 applies to this project and no further environmental review is necessary.

# Laguna Ridge Specific Plan Amendment

Finding: The findings to approve an amendment to the Specific Plan are as follows:

- a. Significant changes to the character of the community have occurred subsequent to the adoption of the Specific Plan which warrants amendments as requested;
- b. The requested amendment would benefit the Specific Plan Area and/or the City;
- c. The amendment is consistent with the General Plan:
- d. The amendment will not adversely affect adjacent property owners and can be property serviced;
- e. Where applicable, the physical constraints of the property area are such that the requested amendment is warranted.

#### Evidence:

a. The area and configuration of the existing commercial land use designation was predicted on an assumed development of a shopping center anchored by a grocery store. Market conditions have demonstrated that a grocery store is not

- feasible. A larger commercial site is needed to accommodate a larger retail anchor tenant.
- b. The amendment benefits the Specific Plan Area and the City by providing retail services at a location convenient to residents of the area, reducing the need to drive greater distances. The commercial development will provide additional jobs and sales tax revenue to the city.
- c. The amendment is consistent with the General Plan, as described previously in the staff report.
- d. The amendment will not adversely affect adjacent property owners. Compatibility with adjacent uses is provided through a combination of building setbacks, walls, and perimeter landscaping. The conditions of approval ensure that adequate public utilities will be provided to the development.
- e. The amendment is not based on physical constraints but based on highest and best land use for the site.

# **Design Review**

<u>Finding</u>: A Design Review shall be granted only when the City Council makes all of the required findings:

- a. The proposed project is consistent with the objectives of the General Plan, complies with applicable zoning regulations, Specific Plan provisions, Special Planning Area provisions, Citywide Design Guidelines, and Improvement Standards adopted by the City;
- b. The proposed architecture, site design, and landscape are suitable for the purposes of the building and the site and will enhance the character of the neighborhood and community;
- c. The architecture, including the character, scale and quality of the design, relationship with the site and other buildings, building materials, colors, screening of exterior appurtenances, exterior lighting and signing and similar elements establishes a clear design concept and is compatible with the character of the buildings on the adjoining and nearby properties;
- d. The proposed project will not create conflicts with vehicular, bicycle, or pedestrian transportation modes of circulation; and
- e. For residential subdivision design review applications, the residential subdivision is well integrated with the City's street network, creates unique neighborhood environments, reflects traditional architectural styles, and establishes a pedestrian friendly environment.

# Evidence:

a. The project site plan has been reviewed in accordance with the provisions of the Citywide Design Guidelines for non-residential projects. As noted in the staff report, the proposed design of the project meets the applicable design

requirements, and that the proposed deviations are appropriate in the context of the project as a whole.

- b. The streetscape corridor improvements, including landscape design, trellis features and walkways are consistent with the theme and standard for the Laguna Ridge Specific Plan. Smaller retail buildings have been clustered along the Whitelock Parkway, enhancing the pedestrian orientation of development. The combination of building setbacks, landscape setbacks and masonry walls ensure compatibility with the adjacent residential uses.
- c. The scale and massing of the Target store has been addressed through the use of variations in wall plane, the variety of colors and materials and the use of architectural features which add visual interest. The shopping has a unified design theme that is reflected in the architecture of the buildings, exterior colors, design of site improvements, landscape plan, lighting plan and uniform sign program.
  - The architecture, including the character, scale and quality of the design, relationship with the site and other buildings, building materials, colors, screening of exterior appurtenances, exterior lighting and signing and similar elements establishes a clear design concept and is compatible with the character of the buildings on the adjoining and nearby properties.
- d. The location and design of driveways onto public streets and the internal circulation ensure safe vehicular access. The project will add pedestrian walkways along its public street frontage. These public walkways are linked with interior walkways which connect buildings and provide a safe route of access through the parking lots and site. The site is adjacent to bike path along the Whitelock Parkway.
- e. The project is not a residential subdivision.

## **Conditional Use Permit**

<u>Finding</u>: The findings to approve a Conditional Use Permit are as follows:

- a. The proposed use is consistent with the General Plan and all applicable provisions of this Title.
- b. The establishment, maintenance or operation of the use applied for will not, under the circumstances of the particular case (location, size, design and operating characteristics), be detrimental to the health, safety, peace, morals, comfort, or general welfare of persons residing or working in the neighborhood of such use, or the general welfare of the City.

#### Evidence:

a. The two aspects of the application which require a Conditional Use Permit are the drive-through facility and the Discount Retail Store. Both are proposed within the context of a retail shopping center which is consistent with the General Plan's commercial land use designation. The proposal is consistent with the zoning ordinance provisions with respect to uses, parking, building setbacks and other code regulations. The drive-through facility is a typical

component of commercial development. The Conditional Use Permit for the Retail Discount Store (Target) is due to the size of the building; the retail use is consistent with the General Plan land use designation.

- b. The proposed drive-through facility will not detrimental to the health, safety, peace morals, comfort or general welfare of people for the following reasons:
  - i. Adequate distance for vehicle stacking is provided:
  - ii. Drive-through is visible from a public street;
  - iii. The drive-through is approximately 100 feet from the nearest residential property line, minimizing any noise impacts; and
  - iv. The site provides a 10-foot landscape buffer and 6-foot masonry wall which separates the shopping center from the abutting residential property, reducing any impacts to residences.

The proposed Discount Retail Store will not detrimental to the health, safety, peace morals, comfort or general welfare of people for the following reasons:

- i. The project features a high quality architectural design which creates visual interest and appeal;
- ii. Substantial landscaping is provided between the building and the abutting public streets, softening the appearance of the buildings;
- iii. Noise impacts from loading operations to adjacent residential properties will be reduced through the required construction of an 8-foot high masonry wall on a 2-foot high berm;
- iv. The retail use will provide convenient shopping to the residents in the surrounding neighborhood, reducing their travel and providing shopping within walking distance; and
- v. The retail use proposed will provide substantial tax revenue to the city, supporting necessary public services to the general public.

## **Tentative Parcel Map**

<u>Finding</u>: Section 66474 of the California Subdivision Map Act requires a City to deny approval of a tentative parcel map if it makes any of the following findings:

- a. That the proposed map is not consistent with applicable general and specific plans as specified in Section 65451.
- b. That the design or improvement of the proposed subdivision is not consistent with applicable general and specific plans.
- c. That the site is not physically suitable for the type of development.
- d. That the site is not physically suitable for the proposed density of development.
- e. That the design of the subdivision or the proposed improvements is likely to cause substantial environmental damage or substantially and avoidably injure fish or wildlife or their habitat.
- f. That the design of the subdivision or type of improvements is likely to cause serious public health problems.

g. That the design of the subdivision or type of improvements will conflict with easements acquired by the public at large, for access through or use of, property within the proposed subdivision.

<u>Evidence</u>: The above Findings #a. through #g. do not apply to the proposed Tentative Parcel Map for the following reasons:

- a. The proposed map is consistent with the Elk Grove General Plan as noted above. The proposed map is consistent with the Laguna Ridge Specific Plan, as amended. The design and improvement of the proposed subdivision is consistent with the General Plan in that it divides the site for commercial development.
- b. The design or improvement of the proposed subdivision for commercial development is consistent with the General Plan and Laguna Ridge Specific Plan. The required road improvements and right-of-way dedication is consistent with the Circulation Element of the General Plan and the Circulation Plan for Laguna Ridge Specific Plan.
- c. The site is physically suitable for commercial development in that it is a flat site with access to two arterial streets.
- d. The Laguna Ridge Specific Plan Environmental Impact Report determined that potential environmental impacts from the design of the subdivision or the proposed improvements will be mitigated to less than significant levels with implementation of the proposed Mitigation Measures and Conditions of Approval, and that a Statement of Overriding Considerations will be adopted by the City Council for those impacts that cannot be mitigated to less than significant levels.
- e. The Environmental Impact Report prepared for the project determined that no potentially serious health problems were identified from the project.
- f. No conflict with easements acquired by the public at large, for access through or use of property within the proposed subdivision has been identified.

**PASSED AND ADOPTED** by the City Council of the City of Elk Grove this 25<sup>th</sup> day of June 2008.

GARY DAVIS MAYOR of the

CITY OF ELK GROVE

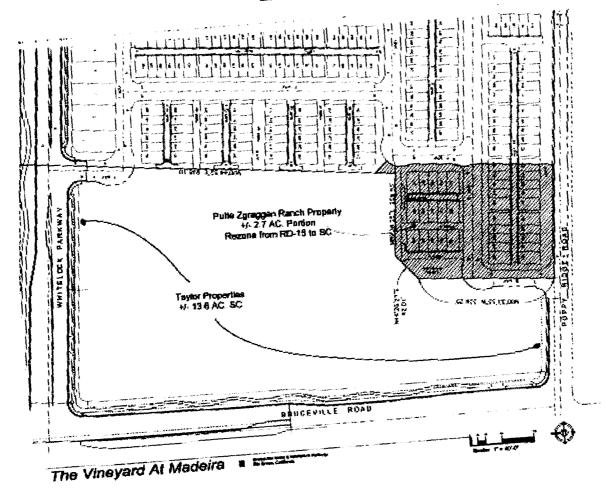
ATTEST:

APPROVED AS TO FORM:

SUSAN J. B! AČKSTON CITY CLERK

SUSAN COCHRAN, CITY ATTORNEY

# EXHIBIT A



Conditions of Approval / Mitigation Measure	Timing/ Implementation	Enforcement/ <u>Monitoring</u>	Verification (date and Signature)
On-Going			
1. The development approved by this action consists of the following:  a. Laguna Ridge Specific Plan Amendment, b. Rezone from RD-15 to SC, c. Tentative Parcel Map to create 6 commercial lots d. Conditional Use Permit for Retail, Discount Store e. Conditional Use Permit for a drive-through at Building #2 (Drug Store/Pharmacy) f. Design review for all development including: i. 10% reduction in required parking for Building #1 Parcel, and ii. Uniform Sign Program. This approval is described in the staff report and associated Exhibits and Attachments dated June 5, 2008.		Development Services, Planning	
2. The Applicant, and any future heirs, successors or assigns (hereinafter referred to as the 'Applicant') shall hold harmless the City, its Council Members, its Planning Commission, officers, agents, employees, and representatives from liability for any award, damages, costs and fees incurred by the City and/or awarded to any plaintiff in an action challenging the validity of this permit or any environmental or other documentation related to approval of this permit. Applicant further agrees to provide a defense for the City in any such action.		Planning	
<ol> <li>This action does not relieve the Applicant of the obligation to comply with all ordinances, statutes, regulations, and procedures.</li> </ol>	On-Going	Planning	

	Conditions of Approval / Mitigation Measure	Timing/ <u>Implementation</u>	Enforcement/ <u>Monitoring</u>	Verification (date and Signature)
4.	The Tentative Parcel Map, Conditional Use Permit and Design Review approvals are valid for three years from the date of City Council approval, unless an extension of time is subsequently approved.	Three years, commencing with the date of approval	Planning	-
5.	If there are any discrepancies between the approved Tentative Parcel Map, Conditional Use Permit or Design Review Exhibits and the conditions of approval, the conditions of approval shall supersede the approved tentative map.	On-Going	Planning	
6.	Construction and building activities shall comply with the Noise Standards of Section 23.60.040 of the Zoning Ordinance.	On-Going	Planning	
7.	The Applicant is notified that this property is part of the Laguna Ridge Specific Plan (LRSP) project (EG-00-062). This project is subject to all applicable mitigation measures and conditions of approval from the LRSP project.	On-Going	Planning	
8.	The Applicant shall record the Laguna Ridge Specific Plan Mitigation Monitoring and Reporting Program for all parcels included in this project, 132-0050-074 and -075. Prior to the issuance of any grading permits, comply with, record, and pay fees for the Mitigation Monitoring and Reporting Program (MMRP) associated with the project. Until the MMRP has been recorded and the estimated MMRP fee of \$10,000 has been paid, no grading, building, sewer connection, water connection, or occupancy permit from the City will be approved.	On-Going	Planning	
9.		On-Going	Public Works	

	Conditions of Approval / Mitigation Measure	Timing/ <u>Implementation</u>	Enforcement/ Monitoring	Verification (date and Signature)
10.	Buildings 2, 3, 4, 5 and 6 shall have Whitelock Parkway address. These addresses shall be illuminated and shall comply with the addressing guidelines.	Ongoing	Cosumnes CSD Fire Department	
11.	Building 1 the proposed Target Store shall have a Bruceville address. The addressing for this building shall be illuminated and comply with the addressing guidelines.	On-Going	Cosumnes CSD Fire Department	
12.	The entrance off of Whitelock Parkway, Bruceville Road and Poppy Ridge Road shall have a minimum turning radius of 50 feet outside and 25 feet inside in both directions for responding emergency vehicles.	On-Going	Cosumnes CSD Fire Department	
13.	The turning radius for emergency vehicles shall have a minimum 50 feet outside and 25 feet inside throughout the entire new project.	On-Going	Cosumnes CSD Fire Department	
14.	The hours of operation for the drive-up/drive-thru facility at Building #2 shall be from 7 am to 10 pm, if it is located within 100 feet of a residential property line. If the use is located greater than 100 feet from a residential property line then there are no restrictions on the hours of operation. The speaker system shall emit no more than 50 decibels.	On-Going	Planning	
15.	Maximum floor area for restaurant use in the shopping center shall not exceed 18,904 square feet.	On-Going	Planning	
Prior	to Improvement Plan Approval and/or Issuance of Gradi	ng Permits		
16.	The applicant shall submit landscape improvement plans (planting and irrigation) which incorporates the City's Zoning Code, Design Guidelines, Water Conserving Landscape Requirements and Conditions of Approval. Plans shall be submitted to the Planning Department and the Public Works Department Plan Checking for review and approval.	Improvement Plans	Planning/City Landscape Architect	

		Timing/	Enforcement/	Verification (date
	Conditions of Approval / Mitigation Measure	<u>Implementation</u>	<u>Monitoring</u>	<u>and Signature)</u>
17.	The trees along the eastern property line adjacent to the 8-foot wall and along the Poppy Ridge Road shall be planted 20 feet on center.	Improvement Plans	Planning/City Landscape Architect	
18.	The Applicant shall prepare and submit the project on- site drainage study in accordance with the drainage study of the latest edition approved Laguna Ridge Specific Plan Supplemental Master Drainage Plan for Local Drainage Area B and to the satisfaction of Public Works.	1st Improvement Plan Submittal or Prior to Issuance of Grading Permit(s)	Public Works	
19.	The Applicant shall prepare and submit a Post-Construction Stormwater Quality Control Plan in accordance with the most recent version of the Stormwater Quality Design Manual for the Sacramento Region. Post-construction source and treatment controls shall be designed in accordance with the City of Elk Grove Improvement Standards and the Stormwater Quality Design Manual. The design of post-construction source and treatment controls shall be submitted for approval with the improvement plans regardless of whether they constitute private or public improvements. A separate maintenance manual describing proper maintenance practices for the specific treatment controls to be constructed shall also be submitted and accepted by the City.	Prior to Improvement Plan Approval and Prior to Issuance of Grading Permits	Public Works	
20.	The Applicant shall provide a maintenance agreement for stormwater quality control treatment device(s) to the satisfaction of Public Works.	Prior to Approval of Improvement Plans and Prior to Issuance of Grading Permits	Public Works	
21.	The Applicant shall design and improve the driveways on Whitelock Parkway, Bruceville Road and Poppy Ridge Road in accordance with Section 4-10 of the City of Elk Grove Improvement Standards and to the satisfaction of Public Works.	Improvement Plans	Public Works	

	Conditions of Approval / Mitigation Measure	Timing/ <u>Implementation</u>	Enforcement/ <u>Monitoring</u>	Verification (date and Signature)
22.	<ul> <li>Access to the site driveways shall be as follows</li> <li>Western Whitelock Parkway driveway – right-in / right-out</li> <li>Eastern Whitelock Parkway driveway – right-in / right-out / left-in / left-out</li> <li>Northern Bruceville Road driveway – right-in / right-out</li> <li>Southern Bruceville Road driveway – right-in / right-out / left-in (the northbound left-turn movement into the existing development on west side of Bruceville Road, as shown on the ultimate striping plan, will be evaluated during future plan review for ultimate striping)</li> <li>Poppy Ridge Road driveway – right-in / right-out / left-in / left-out</li> </ul>	Improvement Plans	Public Works	
23.	All median islands to be constructed within public right-of-way shall be either landscaped or decorative concrete/hardscaped to the satisfaction of Public Works.	Improvement Plan	Public Works	
24.	The Applicant shall submit and obtain City approval of plans and specifications for the construction of public streetlights in accordance with the City of Elk Grove Improvement Standards, including any approved revisions thereto and to the satisfaction of Public Works. Streetlight identification numbers as assigned by Public Works during the first plan review shall be added to plans.	Improvement Plans	Public Works	
25.	The Applicant shall provide trees along Whitelock Parkway behind Building 6 as shown and called out on the attached Figure 1.	Improvement Plans	Public Works, Planning	
26.	The Applicant shall provide pedestrian connectivity along the eastern property boundary. The connection shall be landscaped and provide secure access for	Improvement Plans	Public Works, Planning, Police	

	Conditions of Approval / Mitigation Measure	Timing/ Implementation	Enforcement/ <u>Monitoring</u>	Verification (date and Signature)
	pedestrians while maintaining the noise attenuation functions of the masonry wall. The access will be subject to approval of the Police Chief and will not be required if an acceptable solution is not possible.			
Prior	to Final Map Approval			
27.	The Applicant shall provide a reciprocal access and parking agreement between the parcels of this development.	Prior to Final Map	Public Works	
28.	The Applicant shall provide Business Owner's Association bylaws (CC&R's) which address, at a minimum, common area ownership, maintenance, and joint access for review and acceptance by Public Works.	Prior to Final Map	Public Works	
29.	The Lot Line Adjustment establishing Parcel 1 shown on the tentative map shall be completed prior to recordation of the Final Map.	Final Map	Public Works	
30.	All streets shall be dedicated with a minimum of 40 feet of right of way. If a street is identified, on the tentative map, with less than 40 feet of right-of-way, additional right-way shall be dedicated from either behind the back of curb or back of sidewalk.	Final Map	Public Works	
31.	The Applicant shall dedicate, design and improve the northern half section of Poppy Ridge Road, 19' from the approved centerline to the back of curb. Improvements will be based on a 38-foot back of curb to back of curb residential-collector street with separated sidewalk. All improvements shall be in accordance with the City of Elk Grove Improvement Standards, the Laguna Ridge Specific Plan and to the satisfaction of Public Works.	Final Map	Public Works	
32.	The Applicant shall dedicate, design and improve the intersection of Poppy Ridge Road / Bruceville Road along the property's frontages in a 2-way stop interim	Final Map	Public Works	

	Conditions of Approval / Mitigation Measure	Timing/ <u>Implementation</u>	Enforcement/ <u>Monitoring</u>	Verification (date and Signature)
	condition. The interim intersection shall be based upon an expanded collector / thoroughfare intersection in accordance with the City of Elk Grove Improvement Standards and to the satisfaction of Public Works. Design of the interim improvements will be confirmed during improvement plan review.			
33.	The Applicant shall dedicate, design and improve the easterly half section of Bruceville Road, 48' from the approved centerline to the back of curb in accordance with the City of Elk Grove Improvement Standards, the Laguna Ridge Specific Plan and to the satisfaction of Public Works. The Bruceville Road Phase II Improvement Plans shall be revised to accommodate the right-turn pocket/bus turn out to the southerly most driveway north of Poppy Ridge Road. Design of the interim improvements will be confirmed during improvement plan review.	Final Map	Public Works	
34.	The Applicant shall dedicate a pedestrian easement within the landscape corridors along the project's frontages Bruceville Road and Poppy Ridge Road to the satisfaction of Public Works.	Final Map	Public Works	
35.	The Applicant shall dedicate a 12.5-foot Public Utility Easement not less than 8 feet from back of curb within the landscape corridor adjacent to the commercial center along Bruceville Road, Whitelock Parkway and Poppy Ridge Road to the satisfaction of Public Works.	Final Map	Public Works	
36.	The Applicant shall install appropriate off-site road transitions for Poppy Ridge Road, including all necessary signing and striping, to the satisfaction of Public Works. Transitions will be evaluated and locations determined during Improvement Plan review.	Final Map	Public Works	

	Conditions of Approval / Mitigation Measure	Timing/ Implementation	Enforcement/ Monitoring	Verification (date and Signature)
37.	The Applicant shall dedicate a visibility easement for all driveways along Whitelock Parkway, Bruceville Road and Poppy Ridge Road per Section 4-14 of the City of Elk Grove Improvement Standards and to the satisfaction of Public Works.	Final Map	Public Works	
38.	Improvement plans for off-site public improvements shall be approved by Public Works prior to recordation of final map.	Final Map	Public Works	
39.	The project area shall annex into Street Maintenance Assessment District No. 1 to fund a portion of the additional costs for long-term roadway maintenance related to serving new development. The annexation process can take several months, so applicant should plan accordingly. The application fee for the annexation is due prior to the resolution of Intention to Levy Street maintenance Assessments. For further information on this district, se <a href="https://www.elkgrovecity.org/finance/financial-planning-division/assessment-other-dist-info.htm">www.elkgrovecity.org/finance/financial-planning-division/assessment-other-dist-info.htm</a>	Final Map	Finance	
40.	Connection to the District's sewer system shall be required to the satisfaction of the District. District Design Standards apply to sewer construction.	Final Map	Sacramento Area Sewer District	
41.	Each parcel with a sewage source shall have a separate connection to the District public sewer system. If there is more than one building in any single parcel and the parcel is not proposed for split, then each building on that parcel shall have a separate connection to a private on-site sewer line or the District public sewer line.	Final Map	Sacramento Area Sewer District	
42.	Private sewer service laterals will not be permitted to connect directly to the 15-inch diameter trunk sewer line nor the 12-inch diameter force main in Bruceville Road.	Final Map	Sacramento Area Sewer District	

			<u> </u>	
	Conditions of Approval / Mitigation Measure	Timing/ Implementation	Enforcement/ Monitoring	Verification (date and Signature)
43.	In order to obtain sewer service, construction of District sewer infrastructure may be required. Off site sewer lines may be required as determined by the required sewer studies.	Final Map	Sacramento Area Sewer District	
44.	Sewer easements may be required. All sewer easements shall be dedicated to the District, in a form approved by the District Engineer. All District sewer easements shall be at least 20 feet in width and ensure continuous access for installation and maintenance. The District will provide maintenance only in public right-of-ways and in easements dedicated to the District.	Final Map	Sacramento Area Sewer District	
45.	Demonstrate the existence of, and if needed, abandon the existing easement along the subject property's west boundary and grant the District a sewer access and maintenance easement centered along the existing pipeline near the property's west boundary. Easements from adjoining parcels are not required. All District sewer easements shall be at least 20 feet in width and ensure continuous access for installation and maintenance. All sewer easements shall be dedicated to the District, in a form approved by the District Engineer.	Final Map	Sacramento Area Sewer District	
46.	The subject project owner(s) and successors in interest thereof, shall be responsible for repair and/or replacement of all non-asphalt and/or enhanced surface treatments of streets and drives (such as stamped/colored/decorative concrete, concrete pavers, etc.) within these easements damaged by District maintenance and repair operations, including landscaping, channelizations, lighting, fountain area, sidewalk, and any other appurtenances conflicting therein. This requirement shall be set forth in easement	Final Map	Sacramento Area Sewer District	

	Conditions of Approval / Mitigation Measure	Timing/ Implementation	Enforcement/ <u>Monitoring</u>	Verification (date and Signature)
47.	grant documents and be a covenant running with the land, be responsibility of successors in interest in future land transfers and divisions and by language approved by the District. The District will only replace asphalt and standard concrete roadway/driveway disturbed due to maintenance/repair of its sewer line. If the repair is of decorative or stamped concrete, the District will only replace with standard concrete.  The District requires their sewers to be located a	Final Map	Sacramento Area	
	minimum of 10 feet (measured horizontally from edge of pipe to edge of pipe) from all potable water lines. Separation of sewer line from other parallel utilities, such as storm drain and other 'dry' utilities (electrical, telephone, cable, etc.) shall be a minimum of 7 feet (measured horizontally from the center of pipe to the center of pipe). Any deviation from the above separation due to depth and roadway width must be approved by the District on a case by case basis. Prior to recording the Final Map, the applicant shall prepare a utility plan that will demonstrate that this condition is met.		Sewer District	
Prior	to Acceptance of Public Improvements			
48.	Identification signage issued by Public Works shall be mounted by the Applicant during streetlight installation in accordance with the approved plans. Alterations to streetlight plans shall be updated on record drawings. The Applicant shall submit, in addition to the complete set of improvement plans, a separate electronic file, in PDF format, of only the streetlight plan sheets and voltage calculations on the record drawing CD. Additionally, the Applicant shall complete and submit the City's streetlight data	Prior to Acceptance of Public Improvements	Public Works	

	Conditions of Approval / Mitigation Measure	Timing/ Implementation	Enforcement/ Monitoring	Verification (date and Signature)
	spreadsheet, with complete data for all streetlights installed, on the record drawing CD.			
Prior	to Issuance of Building Permits			
49.	Applicant shall submit architectural, site plan improvements (hardscape, sidewalks, trellis, etc), exterior lighting plans, signs, and walls to determine consistency with applications and conditions of approval. No building permits shall be issued until this determination has been made by the Planning Director.	Prior to building permit issuance	Planning	
50.	Signage on Building 2 and 3 shall have backlit halo illumination as shown on exhibits ELV.3 and ELV.4 respectively. In addition to backlit halo illumination, should signage on Building 2 and 3 include text, lettering or graphics with internally illuminated translucent faces, then the faces shall include a matte finish.	Prior to building permit issuance/ongoing	Planning	
51.	The initial building permit submittal shall include construction plans for a masonry soundwall along the eastern property line. The minimum height of the wall shall be 6 feet. The height of the wall shall be 10 feet for a distance of approximately 410 feet from the PUE of Poppy Ridge Road. The overall 10-foot height shall consist of a 2-foot high berm and an 8-foot high wall. No buildings shall be occupied until the wall has been constructed.	Prior to building permit issuance	Planning	
52.	The site plan submitted with the building permit shall provide a minimum 25-foot setback from Poppy Ridge Road, as measured from the back of curb.	Prior to building permit issuance	Planning	
53.	The treatment of the wall surfaces for Building #1 (Target), as described in the elevations dated received May 27, 2008 shall be revised as follows: "For the Building 1/Target primary wall surfaces to	Prior to building permit issuance	Planning	

	Conditions of Approval / Mitigation Measure	Timing/ Implementation	Enforcement/ <u>Monitoring</u>	Verification (date and Signature)
	receive painted finishes, as an alternate to cement plaster as called out in Exhibits ELV.1, ELV.1.1, and MAT.1, the concrete tilt-up wall surfaces may receive a heavy textured paint/texcoat type finish, specifically TK Products Heavy Texture Finish or equivalent, with colors to match those called out on Exhibits ELV.1, ELV.1.1, and MAT.1. The raised Target sign wall to the right of the main Target entry and the architectural pop-out wall features located along the rear and right side elevations of the building shall be finished in painted cement plaster as called out in Exhibits ELV.1, ELV.1.1, and MAT.1."			
54.	The project may be constructed in phases, with one or more buildings in each phase. Each phase of the project shall have adequate parking, access, and utilities.	Prior to building permit issuance	Planning	
55.	Free-standing monument signs, including the monument sign located along Whitelock Parkway, shall have opaque non-illuminated tenant panel backgrounds with individual push-through acrylic letters with a matte finish intended to minimize excess illumination and glare, as shown in Figure 2.	Prior to building permit issuance for the monument signs	Planning	
Prio	r to Certificate of Occupancy			·
	Upon completion of the installation of the landscaping for the project and or each building, the project landscape architect/designer shall certify that the installed landscape complies with all City Water Conserving Landscape Requirements. Certification shall be accomplished by completion of a Certificate of Conformance on a form provided by the City. Failure to submit a complete and accurate Certificate of Conformance to the Planning Department will delay final approval/occupancy of the project.	Occupancy	Planning/City Landscape Architect	

	Conditions of Approval / Mitigation Measure	Timing/ Implementation	Enforcement/ <u>Monitoring</u>	Verification (date and Signature)
57.	Prior to final inspection or occupancy of the structure on the site a Certificate of Conformance for the installed landscaping shall be provided to the City's landscape architect for approval.	Occupancy	Planning/City Landscape Architect	
58.	The Applicant shall install a 36-foot landscape corridor adjacent to Bruceville Road to the satisfaction of Public Works.	Prior to Occupancy	Public Works	
59.	The Applicant shall install a 25-foot landscape corridor adjacent to Whitelock Parkway to the satisfaction of Public Works.	Prior to Occupancy	Public Works	
60.	The Applicant shall install a 10-foot landscape corridor adjacent to Poppy Ridge Road to the satisfaction of Public Works.	Prior to Occupancy	Public Works	
61.	All required site improvements, including but not limited to landscaping, sidewalks, walls, hardscape, parking lot paving and striping, lighting, shall be completed prior to the occupancy of any building, except as provided by Condition #48 above.	Prior to Occupancy	Planning	
62.	The Applicant shall ensure that the CC&R's for the project limit the hours of illumination for building signs not to exceed 10:00 PM for buildings exposed to Whitelock Pkwy. (Buildings 4, 5 and 6).	Prior to Occupancy	Planning	
63.	The Applicant shall ensure that the CC&R's for the project shall limit the hours of trash/refuse collection/pick-up for Buildings 2, 3, 4, 5 and 6 to be limited to morning hours only, (not later than 12 noon).	Prior to Occupancy	Planning	

#### General Information and Compliance Items:

The following items are noted for the Applicant's information. These items are required by other local agencies, the City, state or federal agencies, and are not conditions of approval of the project.

- a. If there are any discrepancies between the approved tentative map and the conditions of approval, the conditions of approval shall supersede the approved tentative map. (Public Works)
- b. The Applicant shall pay all appropriate development fees charged by the City and other Special Districts providing services to the site. (Public Works)
- c. Any public improvements damaged during construction shall be replaced, by the Applicant, in-kind or with new improvement. (Public Works)
- d. Street (trench) cuts into existing streets require a separate encroachment permit and the payment of street cut fees, by the Applicant. Where multiple street cuts into the same street occur, a single, final surface (pavement) trench repair over all the trench cuts is required. Pavement grinding is required for the full length and width of the trenches. (Public Works)
- e. The Applicant shall design and construct all improvements in accordance with the City of Elk Grove Improvement Standards, as further conditioned herein, and to the satisfaction of Public Works. (Public Works)
- f. All driveways and intersections shall conform to the visibility requirement set forth in the City of Elk Grove Improvement Standards. (Public Works)
- g. The Applicant shall design and construct all driveways in accordance with Section 4-10 of the City Improvement Standards to the satisfaction of Public Works. (Public Works)
- h. Improvement related conditions can be satisfied by completing an approved design, executing an improvement agreement, and providing suitable financial security (e.g. bonds, letter of credit, etc.), all to the satisfaction of the City, prior to the implementation timing required by the condition. (Public Works)
- i. The Applicant may be eligible for reimbursement for the design and construction of infrastructure included in fee programs and/or financing districts as set forth in the respective programs and/or districts. In order to ensure eligibility for reimbursement, the Applicant must follow the policies and procedures in the latest version of "REIMBURSEMENT POLICIES AND PROCEDURES FOR PRIVATELY CONSTRUCTED PUBLIC FACILITIES", which is available from the Public Works Department. (Public Works)
- j. The Applicant shall submit and obtain City approval of plans and specifications for the construction of public improvements and all grading. The drainage system shall be designed in accordance with the accepted Drainage Study to accommodate runoff from the ultimate development and shall meet the City of Elk Grove Improvement Standards, construction standards, storm water design standards, and City of Elk Grove Flood Plain Management Plan and Ordinance in effect at the time of Improvement Plan approval. Street gutter flowlines shall be designed to be above the 10-year frequency flood pursuant to the Floodplain Management Plan. (Public Works)
- k. The Applicant shall complete grading and construct all on-site and off-site drainage improvements in accordance with the approved Improvement Plans. Fulfill all requirements of federal and state permits. (Public Works)
- I. The Applicant shall comply with the regulations of the Federal Emergency Management Agency (FEMA) and the City of Elk Grove Flood Plain Management Ordinance. The lowest finished floor elevation for a habitable building will be a

- minimum of 1 (one) foot above the 100-year frequency water level, certified by a registered Civil Engineer or licensed Land Surveyor, and submitted to the City. Amendments and/or revisions of FEMA flood insurance rate maps will be required for all development located in the federal or local flood zone. All FEMA map revisions (both CLOMR and LOMR) must be approved by the City and fully processed through FEMA. Completed revisions shall be placed on file with the City. (Public Works)
- m. The Applicant shall prepare a Storm Water Pollution and Prevention Plan (SWPPP) to be executed through all phases of grading and project construction. The SWPPP shall incorporate Best Management Practices (BMPs) to ensure that potential water quality impacts during construction phases are minimized. These measures shall be consistent with the City's Improvement Standards and the Land Grading and Erosion Control Ordinance. The SWPPP shall be submitted to the Central Valley Regional Water Quality Control Board for approval and to the City for review. During construction, the Applicant shall implement actions and procedures established to reduce the pollutant loadings in storm drain systems. The project applicant shall implement Best Management Practices (BMPs) in accordance with the SWPPP and the City of Elk Grove Improvement Standards. (Public Works)
- n. In order to mitigate erosion and sediment control problems on the project site, the project shall comply with the City's Land Grading and Erosion Control Ordinance. If the project size is more than one acre, a Notice of Intent (NOI) shall be filed to obtain coverage under the California State Water Resources General Construction Activity Storm Water Permit. Permits are issued by the State Water Resources Control Board, which can provide all applicable information to complete and file the necessary documents. Applicant shall comply with the terms of the general construction permit, the City of Elk Grove Municipal Code, and the NPDES Waste Discharge Requirements for the City of Elk Grove Municipal Storm Sewer Discharges. (Public Works)
- o. Where feasible, biofilter swales and vegetated strips are preferred and shall be utilized in providing biofiltration of pollutants in project runoff prior to entering receiving water body. The project engineer shall consult with the City when designing storm water conveyance facilities, and shall submit designs of these facilities to City for review and approval prior to approval of the grading plans and improvement plans. (Public Works)
- p. The Applicant shall obtain applicable California Department of Fish and Game, U.S. Army Corps of Engineers and other required state and federal permits. The conditions of such permits must be reviewed and considered acceptable by the City. The City will not accept any conservation or other conditional easements on the drainage courses to be conveyed to the City. (Public Works)

#### Sacramento Area Sewer District

- q. Any use of District sewer easements, which is not compatible or interferes with the construction, reconstruction, operation, maintenance, or repair of the District's sanitary sewer(s), shall not be allowed. Each proposed use shall be reviewed and approved in writing by the District Engineer prior to the use of the easement by the Grantor. This includes landscaping. (SASD)
- Developing this property will require the payment of sewer impact fees.
   Applicant should contact the Fee Quote Desk at 876-6100 for sewer impact fee information. (SASD)

#### Finance

s. The project applicant shall pay all applicable City of Elk Grove administered development impact fees in effect at the time of building permit issuance. For further information on development related fees, see the 2008 Development Related Fee Booklet at:

www.elkgrovecity.org/finance/financial-planning-division/drf-information.htm Applicants are also advised to review the Planned Fee Updates portion of the web page, and are encouraged to sign up for email updates on the 2008 Development Related Fee Booklet and the Planned Fee Updates links on the web page (see the upper right corner of these web pages).

## **Elk Grove Community Services District Fire**

- t. Dead-end streets in excess of 150 feet require emergency vehicle turn-around.
- u. Any and all gates impeding fire lanes or roadways shall comply with Appendix VII of the 2002 Sacramento County Fire Code.
- v. All civil engineering plans are required to be submitted in an electronic format. When plans are ready for final signature, it is required that the engineering firm submits an electronic copy of the complete plan as it appears in the approved printed plans with addresses. All electronic formats shall be submitted on Windows/DOS formatted diskettes, zip disks or on compact disk (CD). E-mailed copies will <u>not</u> be accepted at this time. The electronic submittal shall include ALL supporting drawing files and ALL drawing files pertaining to the project, including XREFs. The digital submittal shall be ONLY in the following data format listed below:
  - a. DWG (Applies to AUOCAD drawing file) any AutoCAD DWG version is accepted
- w. All commercial buildings, in excess of 3,599 square feet shall be equipped with an approved automatic fire sprinkler system.
- x. Commercial developments in excess of 10,000 square feet require looped fire mains of a minimum of ten (10) inch diameter to supply fire hydrants spaced at a maximum of 300-foot intervals. This on-site fire main shall be connected to the municipal water main at not less than two (2) points.
- y. This development is required to provide fire flow from a public water system capable of delivering at a minimum 50 PSI static pressure and 3,000 GPM at 20 PSI residual pressure in commercial areas and 50 PSI static pressure. Buildings of certain types of construction, size, and use may need additional fire flow or the application of mitigating efforts to meet fire flows above this minimum.
- z. All required roadways, street signs, addresses, water mains, fire hydrants, and fire flows shall be provided prior to the existence of any combustible construction or storage. The slope of access roadways shall not exceed 10% for asphalt and 5% for concrete. The roadways shall be constructed to a 20-foot minimum width of three (3) inches AC over six (6) inches AB with good drainage.
- aa. EGCSDFD approved traffic pre-emption devices of a type approved by the Elk Grove Fire Department shall be installed on all traffic signal devices erected or modified by this development. These devices shall be installed and functioning prior to any occupancy and at no cost to the Elk Grove Fire Department.
- bb. Required fire alarm systems shall be connected to a UL listed central station approved by the Sacramento County Regional Communications Center.
- cc. The installation of on-site or off-site fire protection equipment including fire hydrants and water mains shall meet the standards of the Elk Grove Fire Department and the water purveyor having jurisdiction.


dd. The installation of roadway gates, addresses, landscaping, pipe bollards, fuel tanks, masonry sound walls tree wells and/or all other traffic calming devices is subject to standards outlined by the Elk Grove Fire Department. All proposed traffic-mitigation plans shall be submitted to the Elk Grove CSD Fire Department for review and approval prior to installation.

#### Sacramento Regional County Sanitation District


- ee Developing this property will require payment of sewer impact fees. SRCSD impact fees shall be paid prior to the issuance of building permits. The applicant should contact the Sewer fee Quote Desk at 916-876-6100 for sewer fee information.
- ff SRCSD will issue sewer permits to connect to the system if it is determined that capacity is available and the property has met all other requirements for service. This process is "first come, first served." There is no guarantee that capacity will be available when actual requests for sewer service are made. Once connected, the property has the entitlement to use the system. However, its entitlement is limited to the capacity accounted for the payment of the appropriate SRCSD fees.

FIGURE 1: Improvement Plan Addition of Trees on Whitelock Parkway

Condition of Approval 25



# FIGURE 2: Free-Standing Monument Signs Condition of Approval 55



# CERTIFICATION **ELK GROVE CITY COUNCIL RESOLUTION NO. 2008-152**

STATE OF CALIFORNIA	)	
COUNTY OF SACRAMENTO	)	SS
CITY OF ELK GROVE	)	

I, Susan J. Blackston, City Clerk of the City of Elk Grove, California, do hereby certify that the foregoing resolution was duly introduced, approved, and adopted by the City Council of the City of Elk Grove at a regular meeting of said Council held on June 25, 2008 by the following vote:

AYES:

**COUNCILMEMBERS:** 

Davis, Hume, Scherman, Leary, Cooper

NOES:

**COUNCILMEMBERS:** 

None

ABSTAIN: COUNCILMEMBERS:

None

ABSENT:

**COUNCILMEMBERS:** 

None

Susan J. Blackston, City Clerk City of Elk Grove, California